



# Petition Hearing -Cabinet Member for Public Safety & Transport

Date:

WEDNESDAY, 9 FEBRUARY 2022

Time:

7.20 PM

Venue:

COMMITTEE ROOM 5 -CIVIC CENTRE, HIGH STREET, UXBRIDGE

Meeting Details:

Members of the Public and Media are welcome to attend. This meeting may also be

broadcast live.

You can view the agenda at <a href="www.hillingdon.gov.uk">www.hillingdon.gov.uk</a> or use a smart phone camera and scan the code below:



#### Cabinet Member hearing the petition(s):

Councillor John Riley, Cabinet Member for Public Safety and Transport

#### How the hearing works:

The petition organiser (or his/her nominee) can address the Cabinet Member for a short time and in turn the Cabinet Member may also ask questions.

Local ward councillors are invited to these hearings and may also be in attendance.

After hearing all the views expressed, the Cabinet Member will make a formal decision. This decision will be published and sent to the petition organisers shortly after the meeting confirming the action to be taken by the Council.

Published: 01 February 2022

Contact: Liz Penny Tel: 01895 250185

Email: epenny@hillingdon.gov.uk

Putting our residents first

Lloyd White
Head of Democratic Services
London Borough of Hillingdon,
Phase II, Civic Centre, High Street, Uxbridge, UB8 1UW

# Useful information for petitioners attending

#### Travel and parking

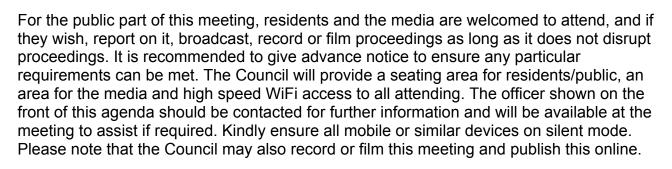
Bus routes 427, U1, U3, U4 and U7 all stop at the Civic Centre. Uxbridge underground station, with the Piccadilly and Metropolitan lines, is a short walk away. Limited parking is available at the Civic Centre. For details on availability and how to book a parking space, please contact Democratic Services.

Please enter via main reception and visit the security desk to sign-in and collect a visitor's pass. You will then be directed to the Committee Room.

#### **Accessibility**

For accessibility options regarding this agenda please contact Democratic Services. For those hard of hearing an Induction Loop System is available for use in the various meeting rooms.

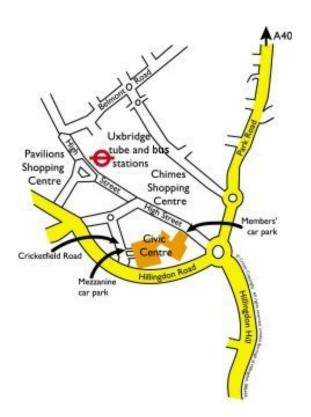
### Attending, reporting and filming of meetings



#### **Emergency procedures**

If there is a FIRE, you will hear a continuous alarm. Please follow the signs to the nearest FIRE EXIT and assemble on the Civic Centre forecourt. Lifts must not be used unless instructed by a Fire Marshal or Security Officer.

In the event of a SECURITY INCIDENT, follow instructions issued via the tannoy, a Fire Marshal or a Security Officer. Those unable to evacuate using the stairs, should make their way to the signed refuge locations.



# Agenda

#### **CHAIRMAN'S ANNOUNCEMENTS**

- 1 Declarations of Interest in matters coming before this meeting
- 2 To confirm that the business of the meeting will take place in public
- **3** To consider the report of the officers on the following petitions received:

## PART 1 - MEMBERS, PUBLIC AND PRESS MAY ATTEND

	Start Time	Title of Report	Ward	Page
4	7.20pm	Harefield Road, Uxbridge - Petition Requesting Traffic Calming Measures, 20mph Speed Limit, Pedestrian Crossing and a Review of the Parking Management Scheme	UXBRIDGE NORTH	1 - 8



## Agenda Item 4

# HAREFIELD ROAD, UXBRIDGE - PETITION REQUESTING TRAFFIC CALMING MEASURES, 20MPH SPEED LIMIT, A PEDESTRIAN CROSSING AND A REVIEW OF THE PARKING MANAGEMENT SCHEME

Cabinet Member(s)	Councillor John Riley					
Cabinet Portfolio(s)	Cabinet Member for Public Safety and Transport					
Officer Contact(s)	Steven Austin – Infrastructure, Transport and Building Services					
Papers with report	Appendix A					
HEADLINES						
Summary	To inform the Cabinet Member that a petition has been received requesting traffic calming measures, a 20mph speed limit, a pedestrian crossing and a review of the Parking Management Scheme in Harefield Road, Uxbridge.					
Putting our Residents First	This report supports the Council objective of Our People. The request can be considered as part of the Council's annual programme of road safety initiatives.					
Financial Cost	If the Cabinet Member is minded to agree to undertake independent speed and traffic surveys, the cost is estimated at £85 per location, which will be managed through existing Transportation revenue budgets.					
Relevant Select Committee	Public Safety and Transport Select Committee					
Relevant Ward(s)	Uxbridge North					

#### **RECOMMENDATIONS**

That the Cabinet Member for Planning and Transportation:

- 1. meets with petitioners and listens to their concerns over vehicle speeds and their request for traffic calming measures, a 20mph speed limit and a review of the current operational times of the Parking Management Scheme.
- 2. notes results of the previous 24/7 independent speed and traffic surveys in September 2019 and, subject to the outcome of the above, decides if there is sufficient evidence to commission further 24/7 traffic and speed surveys on Harefield Road, Uxbridge at locations agreed with petitioners and Ward Councillors.

Cabinet Member Petition Hearing – 9 February 2022 Part I – Public Page 1 3. subject to the outcome of discussions with petitioners, asks officers to add the request to review the current operational times of the Parking Management Scheme to the extensive parking scheme programme for informal consultation.

#### Reasons for recommendations

The Petition Hearing will provide a valuable opportunity to hear directly from the petitioners of their concerns and suggestions.

#### Alternative options considered / risk management

None at this stage.

#### **Select Committee comments**

None at this stage.

#### SUPPORTING INFORMATION

1. A petition with 55 signatures signed by residents of Harefield Road, Uxbridge has been submitted to the Council under the following heading

"To avoid the unreasonable number of 'damage only' accidents to vehicles in Harefield Road due to double parking. There is also a risk of injury for residents who have to park their car with the drivers' side on the road due to high kerbs.

Traffic calming in the middle to lower end of Harefield Road from Gravel Hill to past Lancaster Road. "Slow" signs, 20 mph speed limit, traffic cushions, and a crossing between Nos. 109 and 121.

A review of residents' permits to avoid shoppers using residents' bays at the weekend and some evenings"

A plan of the area is attached as Appendix A.

- 2. Harefield Road (B467) is classified as a borough secondary distributor road and is a main north-south route between Uxbridge Town Centre and the A40 at Swakeleys Roundabout. Both the U9 and U10 bus routes run along Harefield Road and it also forms part of the emergency route network for the emergency services.
- 3. Harefield Road is a historic thoroughfare and was marked on a 1757 map of the County of Middlesex by John Rocque. The current road layout is broadly the same as it was then. The width of the carriageway varies from between 8.7 metres at its widest point and 5.4 metres at its narrowest.
- 4. The Cabinet Member may be aware that, following previous concerns raised by residents over vehicle speeds, his predecessor asked that independent 24/7 speed and traffic surveys be commissioned which took place between 16<sup>th</sup> and 2<sup>nd</sup> September 2019.

- 5. As the Cabinet Member will be aware, independent traffic surveys are a reliable and well-established means to understand the real situation on the ground. The surveys generally use specialist equipment, including pneumatic tubes which are mounted temporarily on the road surface, fitted transversely across the whole width of the carriageway. These devices are installed for a period of at least a week to ten days and monitor traffic movements on a '24/7' basis. The equipment is sufficiently sophisticated that, not only can it record traffic speeds at any given time, but also the size and type of vehicle, from motorcycles to large multi-axled lorries.
- 6. The results of these previous surveys are tabulated below but, in all instances, the 85<sup>th</sup> percentile is in the range between 30mph and 38mph. The so-called called '85<sup>th</sup> percentile speeds' are the speeds at or below which 85 percent of traffic was found to be travelling and these statistics are used internationally as a standard assessment tool; obviously they are higher than an 'average' speed and show how fast the vast majority of traffic is travelling. As can been seen the fastest speeds were recorded towards the northern section of Harefield Road.

Location	85% MPH	Total vehicles	35 -40 mph	40 - 45 mph	45 - 50 mph	50 - 55 mph	55 - 60 mph	60 -100 mph
North of Gravel Hill								
Northbound	38	24,242	3,467	1,415	783	356	135	98
Southbound	35	17,742	2,061	420	104	26	11	5
South of Colnedale Road								
Northbound	31	25,436	855	184	87	21	6	8
Southbound	30	19,070	467	107	18	9	0	4
North of Pages Lane								
Northbound	33	27,709	1,982	447	125	32	14	6
Southbound	30	21,485	621	109	31	15	2	2
South of Bawtree Road								
Northbound	31	27,296	988	201	46	11	4	3
Southbound	32	20,807	846	147	32	9	1	1

- 7. The data captured was shared with the Cabinet Member and Local Ward Councillors who, after reviewing the evidence, asked Council Officers to develop proposals to reduce traffic speeds in the section of Harefield Road between Gravel Hill and Hillman Close where vehicle speeds were observed to be at their highest.
- 8. A scheme was subsequently developed which has been subject to a recent informal consultation with directly affected residents. The results of this consultation are being analysed and will be reported to the Cabinet Member separately.
- 9. Although at the time Ward Councillors were minded to only support engineering measures in the northern section of Harefield Road, it is recommended that the Cabinet

Member meets with petitioners and listens to their concerns. Based on their testimony and noting the results of the previous surveys, the Cabinet Member may decide if there is enough evidence to commission further surveys at locations suggested by petitioners and Ward Councillors.

- 10. Petitioners have also asked that the current Parking Management Scheme is reviewed as non-residential parking is taking place outside of the current controlled hours of Monday to Saturday 9am to 5pm. Given the proximity to Uxbridge town centre, Harefield Road could be an attractive place for non-residents to park in the evening and on Sunday.
- 11. The Cabinet Member will recall hearing a similar petition from residents in nearby roads also asking for a possible extension to the times the scheme in their area operates. It would appear that the parking pressures in the area are increasing. It would therefore seem appropriate to add this request to the extensive parking scheme programme for a possible informal consultation with residents in an area agreed with local Ward Councillors.

#### **Financial Implications**

If the Cabinet Member is minded to agree to undertake independent speed and traffic surveys, the cost is estimated at £85 per location, which will be managed through existing Transportation revenue budgets.

The Cabinet Member may also decide to add the request to review the current operational aspects of the Parking Management Scheme in the area to the extensive Parking Scheme Programme for possible informal consultation. If works are subsequently required, funding would need to be identified from a suitable source.

#### **RESIDENT BENEFIT & CONSULTATION**

The benefit or impact upon Hillingdon residents, service users and communities

To allow the Cabinet Member to consider the petitioners' request.

#### Consultation carried out or required

None at this stage.

#### CORPORATE CONSIDERATIONS

#### **Corporate Finance**

Corporate Finance has reviewed the recommendations to this report and concurs with the financial implications as set out above.

#### Legal

The Borough Solicitor confirms that there are no specific legal implications arising from this report.

#### **Infrastructure / Asset Management**

None at this stage.

Comments from other relevant service areas

None at this stage.

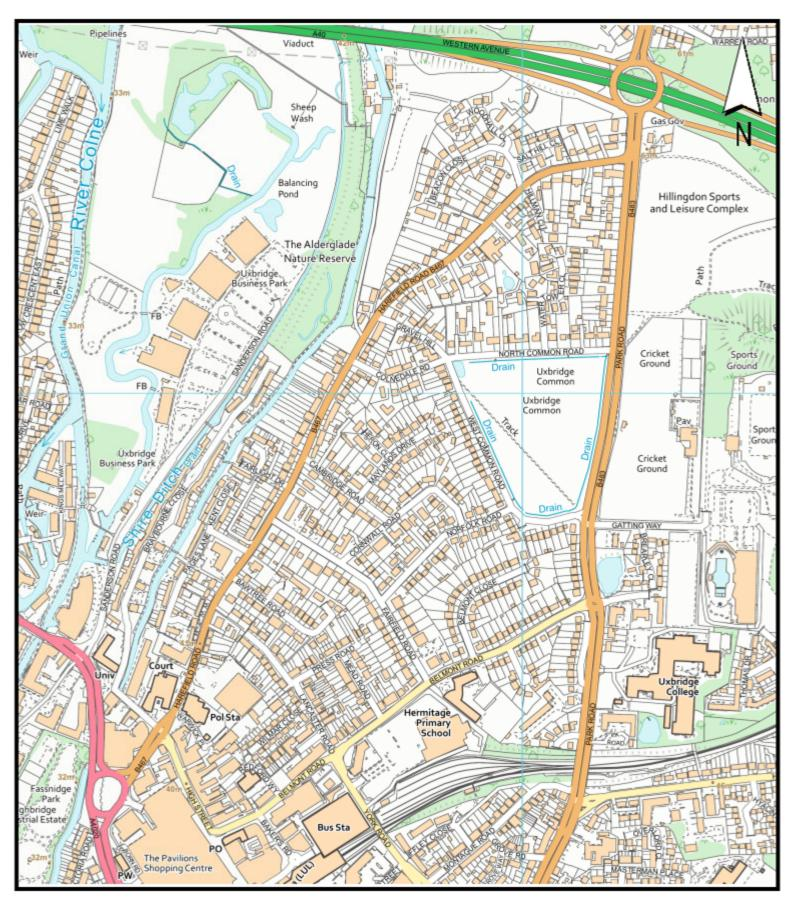
### **BACKGROUND PAPERS**

Petition received.

## TITLE OF ANY APPENDICES

Appendix A - Location plan





Harefield Road, Uxbridge Location plan Appendix A

January 2022 Scale 1:7,000



